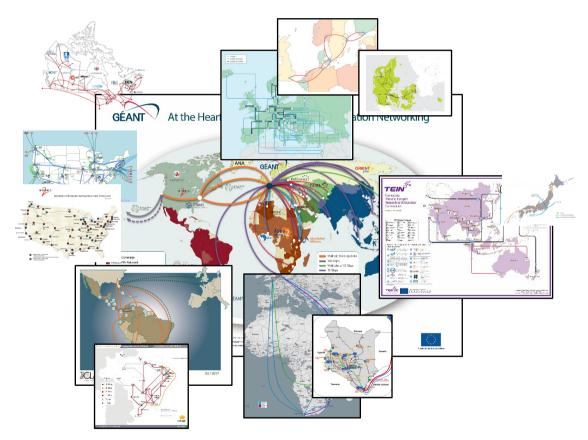
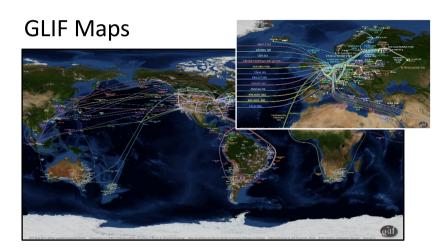
Global R&E Network Interactive Map

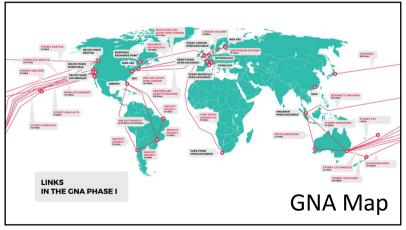
GREN Mapping Working Group
GNA Technical WG meeting
17 September 2018

The (Static) Story so Far...



Global, Regional and National Backbone Maps



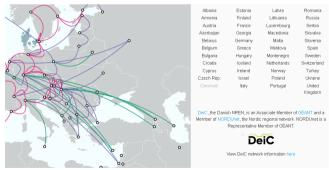


The GÉANT Interactive Map

http://map.geant.org



Global connectivity between GÉANT and other world regions



NREN Information and links



Regional network maps



Link information (network, speed, end points, funding)



PoP Information

Global REN Map Proposal – The Why?

- Support creation of maps
 - Avoid inconsistencies across maps
 - Enable organisational, domain specific, or special purpose maps (i.e, GNA)
- Useful tool for users:
 - Shows (whether/how) they reach counterparts in other parts of the world
 - Has the potential to show where global services (e.g. eduroam) are available
- Useful marketing tool for stakeholders:
 - Shows investors (institutions, public funding bodies) how their investment harnesses a huge global investment in R&E networking infrastructure
 - In countries where stakeholders doubt the need for an NRENs, demonstrates concisely that the NREN model is accepted as necessary the world over...

Global REN Map Charter

- Initial criteria for the success of a map visualisation:
 - Dynamic/interactive map, zoomable with selectable layers & sections, (also printable);
 - Ability to show intra- and inter-NREN nodes & connections, including meta information (e.g. link speed);
 - Ability to show connected institutions and major science infrastructure & instruments;
 - Data to be maintained by individual (N)REN operators & collected automatically in a common format, (reduces update overhead)
 - Achieve a critical mass of participation.

Next Steps...

- Working group involving CANARIE, GÉANT, Internet2, NORDUnet working on:
 - Outline of use cases; to be shared at GNA meeting at SC18; will invite community for further input
 - Draft metadata requirements to be included in technical solution to meet initial success criteria
 - Present user stories at future GNA meeting (Orlando?)
- THIS IS A GLOBAL COLLABORATION:
 - For Global REN Map to be successful, buy-in of RENs around the global to input data is vital.
 - Development will require software development input. NRENs invited to contact members of coordinating team if they might be able to assist.